

Economy and Place Directorate

West Offices Station Rise York YOI 6GA

Tel: 01904 553496 Email: ben.potter@york.gov.uk

Our Ref: TP/160003/19/01

11 February 2019

Dear Resident,

CONSULTATION: Options for changes to parking on Bishopthorpe Road

In response to a petition submitted to the City of York Council's Executive Member for Transport concerning Bishopthorpe Road crossing points, the Council's Transport team was asked to undertake a detailed review. It was specifically requested that this include an assessment of the crossing point at the junction of Bishopthorpe Road and Campleshon Road, in part due to concerns raised by parents and children at Knavesmire Primary school.

Separately, the Transport team at the Council was also contacted last year by Micklegate Ward Councillor, Jonny Crawshaw on behalf of concerned Knavesmire Primary School parents regarding the crossing point on Bishopthorpe Road close to its junction with Campleshon Road.

The site was reviewed and four options developed to improve visibility for pedestrians using the crossing point. These are described below and plans illustrating the proposals and providing some pros and cons for each option are enclosed.

Option 1 - 20m extension to the existing no waiting at any time restrictions (Double Yellow Lines) and a small extension to the buildout to allow the crossing width to be increased by 0.8m.

Option 2 - 20m part-time no waiting restriction (Single Yellow Line) enforceable 8am - 5pm, Monday to Friday (times subject to confirmation) and a small extension to the buildout to allow the crossing width to be increased by 0.8m.



Option 3 - Scheme provides a 20m extension to the existing build-out along with no waiting at any time parking restrictions (Double Yellow Lines).

Option 4 - Scheme removes the existing refuge island and right lane and builds out the kerbs to reduce the overall crossing length. Crossing width widened by 0.8m.

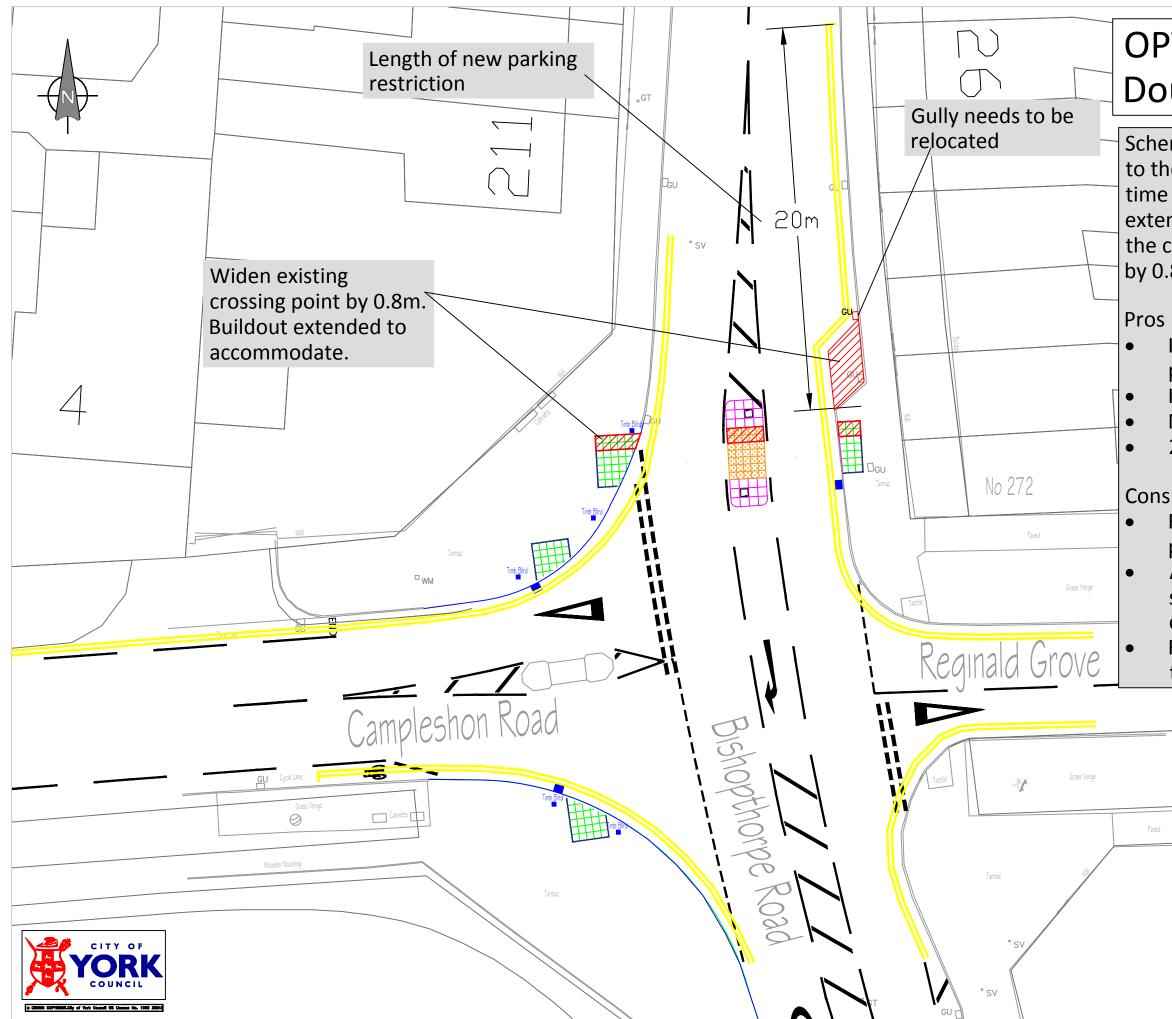
If you would like to make any comments, positive or negative regarding these proposals, please submit them to me no later than **Monday 25th February 2019**, preferably in writing or by email. All comments will be included in a report to the Executive Member for Transport and Planning to help decide if any proposals should proceed.

If the proposals are approved, a traffic regulation order would be required for the parking restrictions. This would be advertised in the local press and by posting notices on site, any objections to the scheme at this stage would also be considered by the Executive Member for Transport and Planning.

Please note that any comments submitted should relate only to this location. Any comments relating to highways issues at other locations will <u>not</u> be considered as part of this consultation.

Yours faithfully,

Ben Potter Engineer – Transport Projects



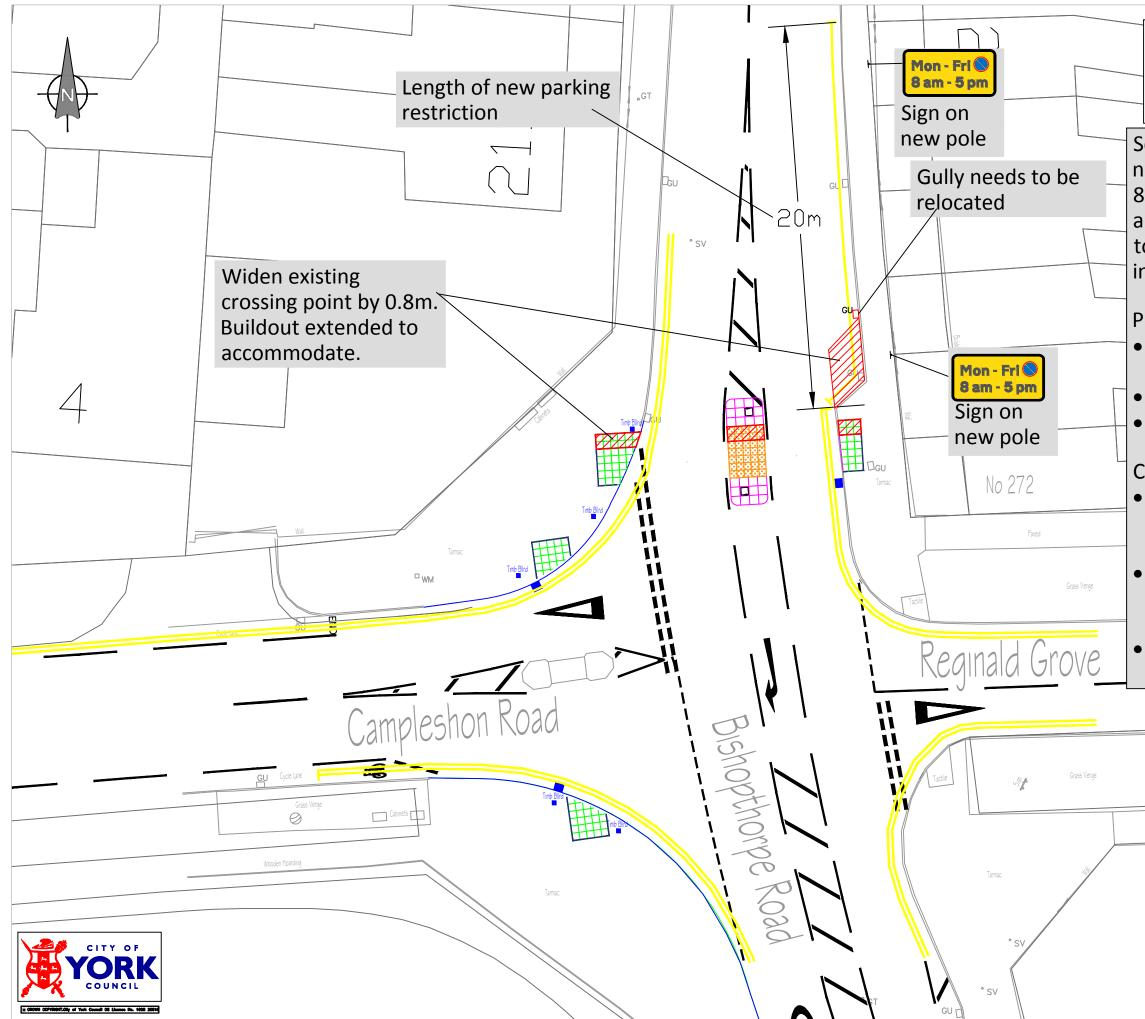
OPTION 1 Double Yellow Lines

Scheme provides a 20m extension to the existing no waiting at any time restrictions and a small extension to the buildout to allow the crossing width to be increased by 0.8m.

Improves visibility for pedestrians. Improves crossing width. No signs required. 24hr restriction.

Reduces available on street parking. Allows loading and unloading so short stay parking could still occur. Requires regular enforcement to be effective.

Pared		
	Paud	
	i sicu	
		Г



OPTION 2 Single Yellow Line

Scheme provides a 20m part-time no waiting restriction enforceable 8am - 5pm, Monday to Friday and a small extension to the buildout to allow the crossing width to be increased by 0.8m.

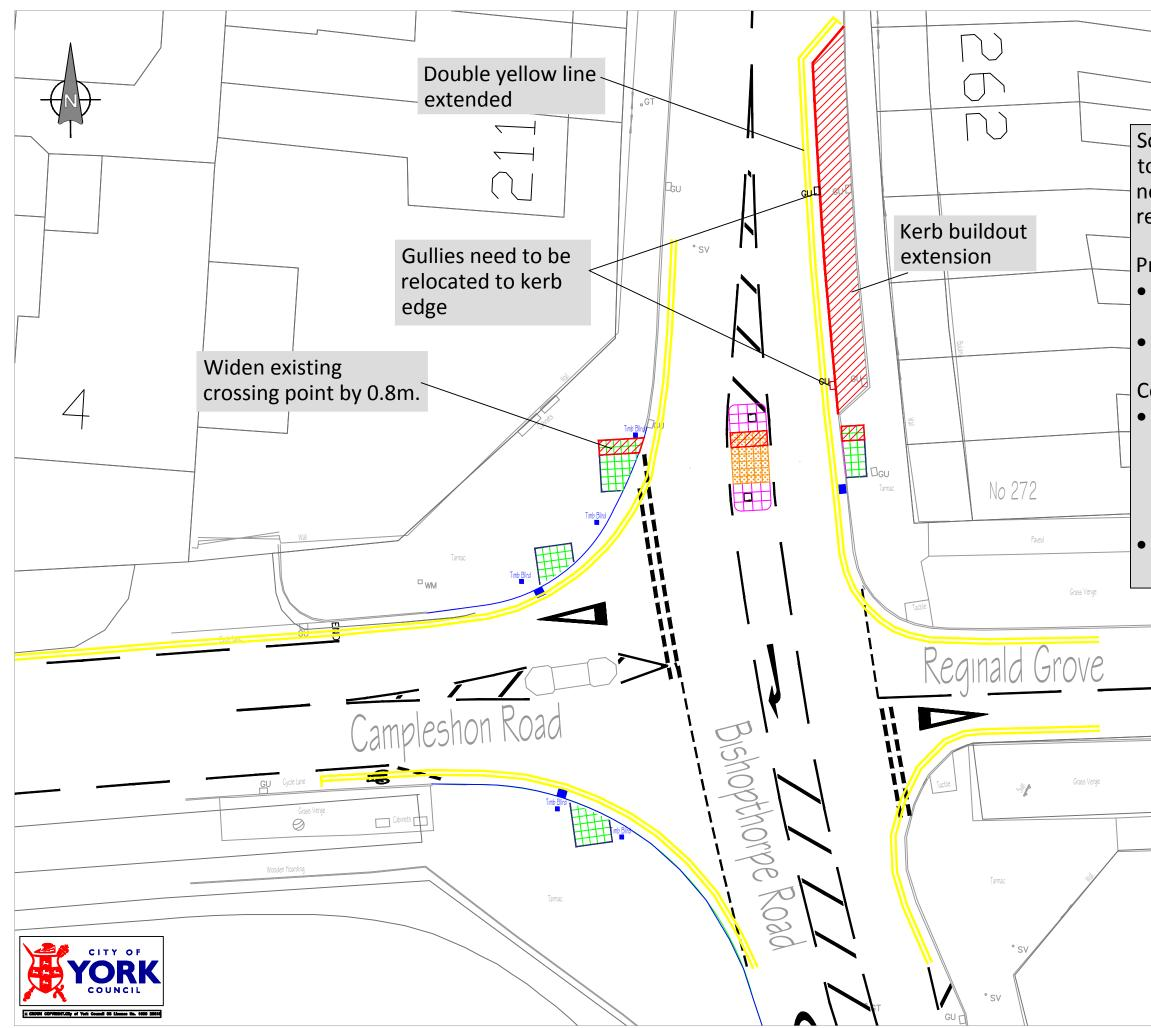
Pros

Improves visibility for pedestrians. Improves crossing width. Allows parking off-peak.

Cons

Requires two signs to be installed increasing street clutter. Allows loading and unloading so short stay parking could still occur. Requires regular enforcement to be effective.

Paied	



OPTION 3 Extend Build-out

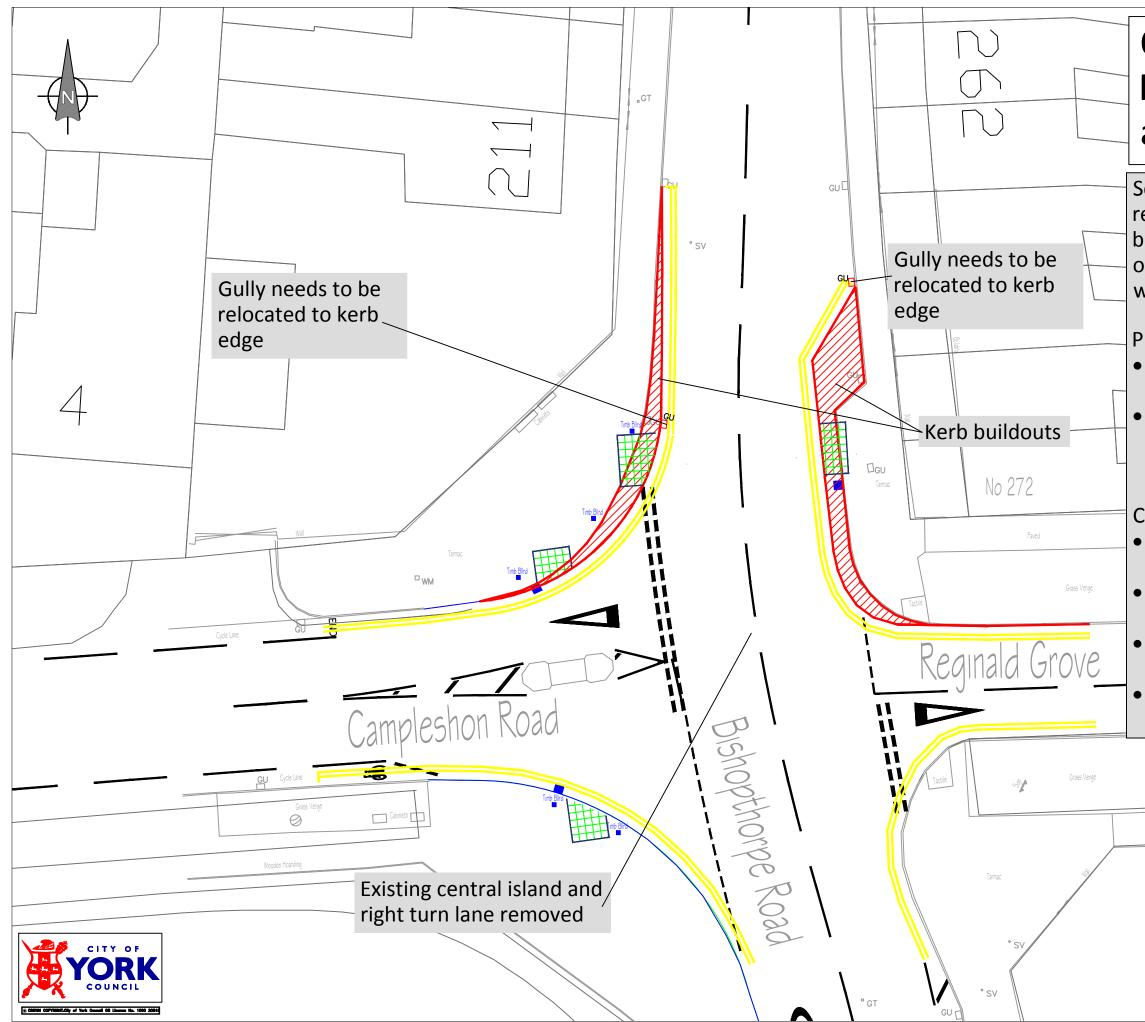
Scheme provides a 20m extension to the existing build-out along with no waiting at any time parking restrictions.

Pros

Improves visibility for pedestrians. Improves crossing width.

Cons

Allows loading and unloading so short stay parking could still occur. (Reduced in this option due to the inclusion of the build-out) High cost, due to the level of construction required.



OPTION 4 Remove refuge and right turn lane

Scheme removes the existing refuge island and right lane and builds out the kerbs to reduce the overall crossing length. Crossing width widened by 0.8m.

Pros

Improves visibility for pedestrians. Improved crossing width allows more pedestrian to wait at the kerb edge.

Cons

Pedestrians can no longer cross the road in two stages. Loss of right turn lane may lead to queuing traffic. Loss of pinchpoint could lead to increase in vehicle speeds. High cost, due to the level of construction required.

Paved	
1 2100	